















The first recorded fire of 2016 was an abandoned campfire in Rocky Mountain NP. Human caused starts continue to be the typical early season fire occurrences.

In middle February a 1,773 ac. Fire was reported in Weld County and by the end of February we had 5 fires on the Grasslands, 2 of which had exceeded 100 acres.

The first lightning fire was reported on May 30th on the CLRD for .1 ac.

On July 9th the Cold Springs fire started on private land in Boulder County and due to high winds burned 606 acres of FS and private mix and destroyed several homes.

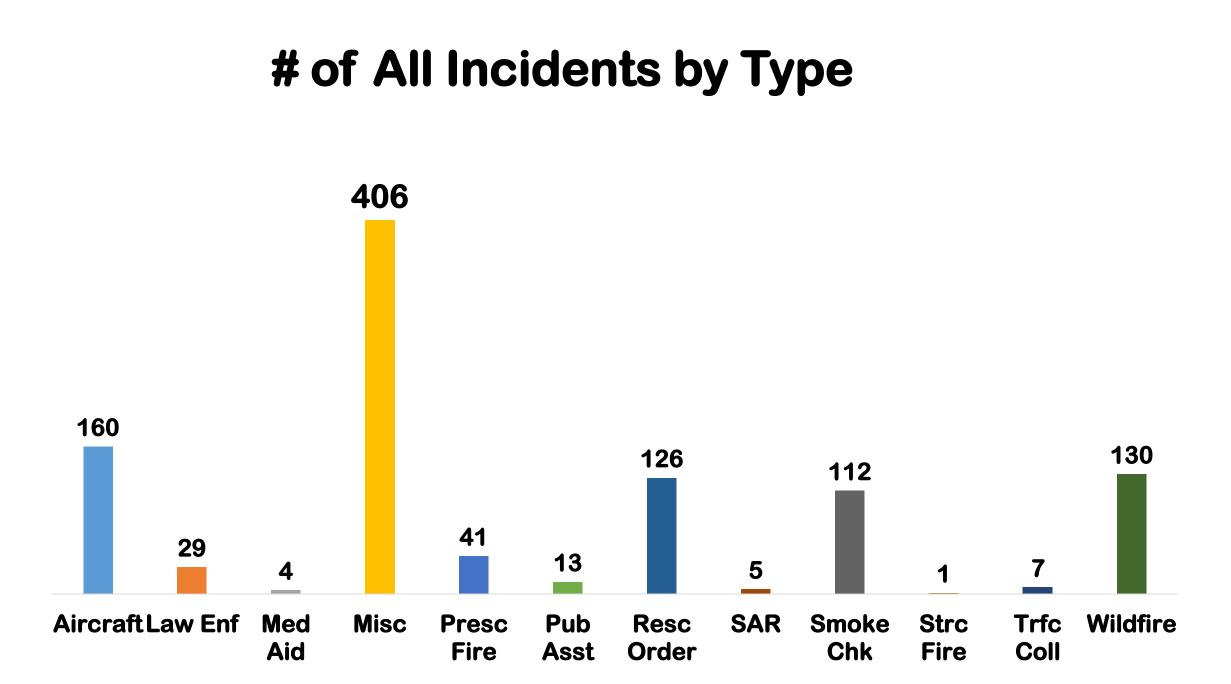
A RMA T2IMT (Black Team) was assigned for 5 days.

FTC went into a PL2 at that time and remained there until late Sept.

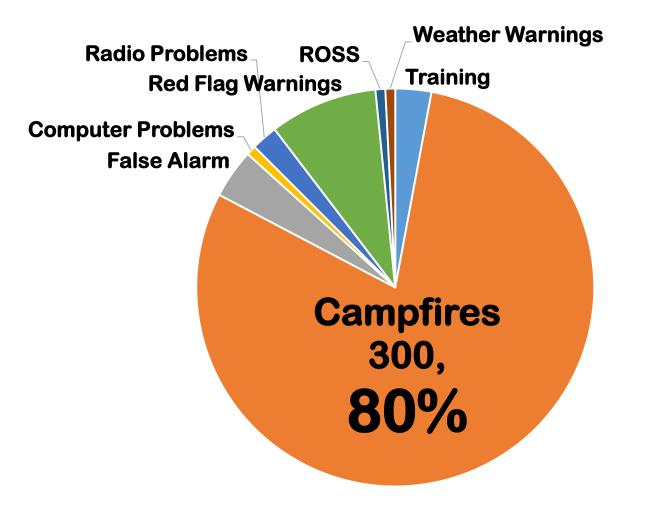
On Sept. 4th the Starwood fire was ignited by lightning, also on private land, and burned a total of 301 acres, and was managed by a local Type 3 organization.

FTC continued to provide support all summer and fall to the regional and national FF effort.

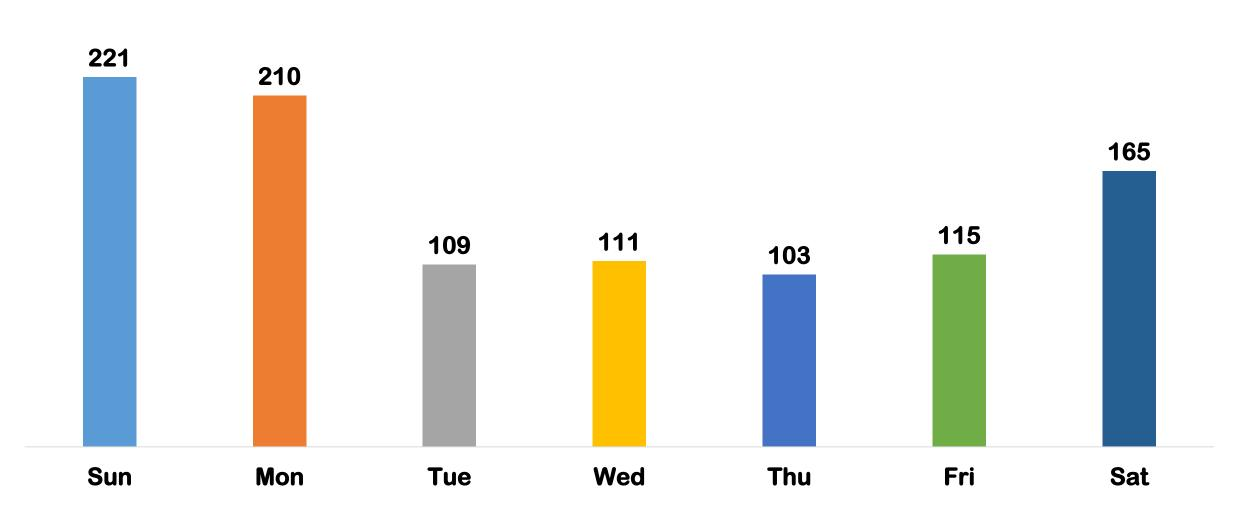
The last fire of the year was reported on the 26th day of December, when a tree fell onto a powerline due to high winds and burned 7 ac. Of FS land.



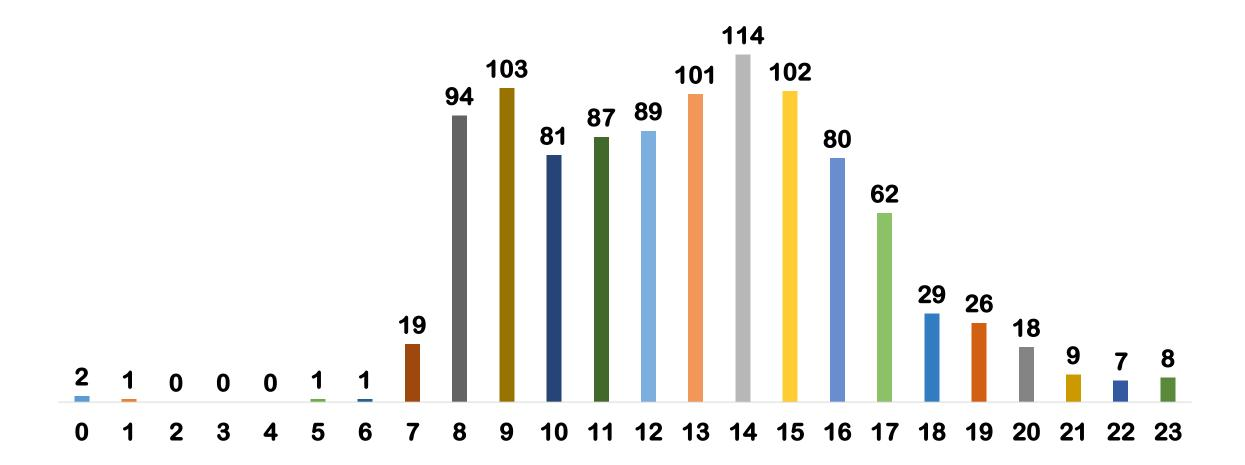
Miscellaneous Incident Breakdown



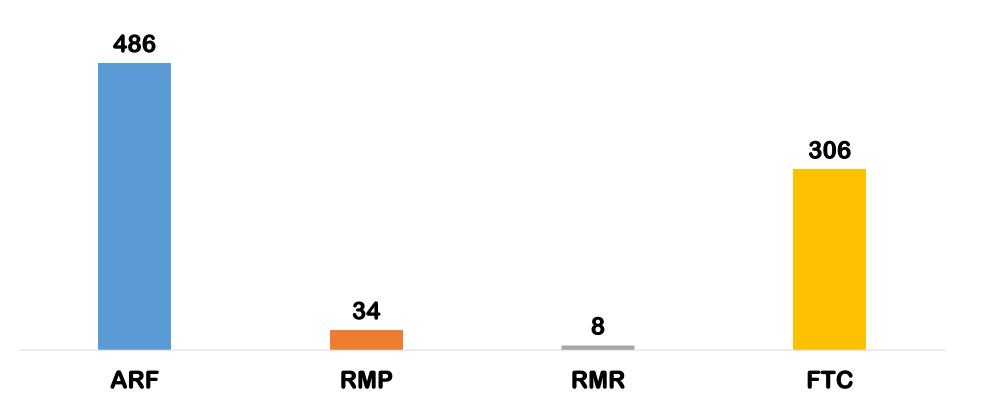
of All Incidents by Day of Week



of All Incidents by Time of Day



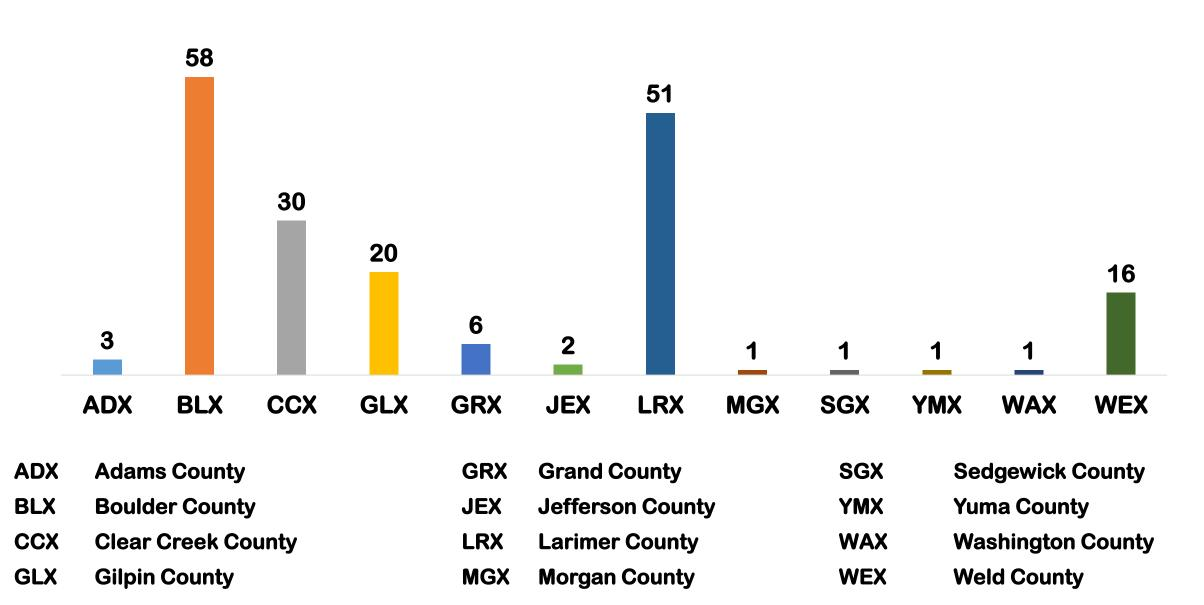
Total # of Incidents by Federal Agency



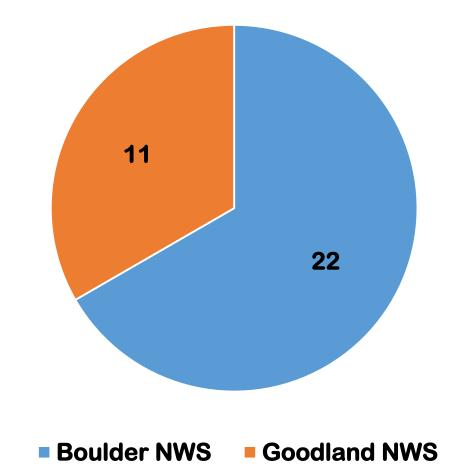
- ARF Arapaho-Roosevelt NF & Pawnee NG
- **RMP** Rocky Mountain NP

- **RMR** Rocky Mountain Arsenal
- **FTC** Fort Collins Interagency Dispatch Center

Total # of All Incidents by County



Red Flags Warning by NWS Office



2016 FTC Zone Fire Totals

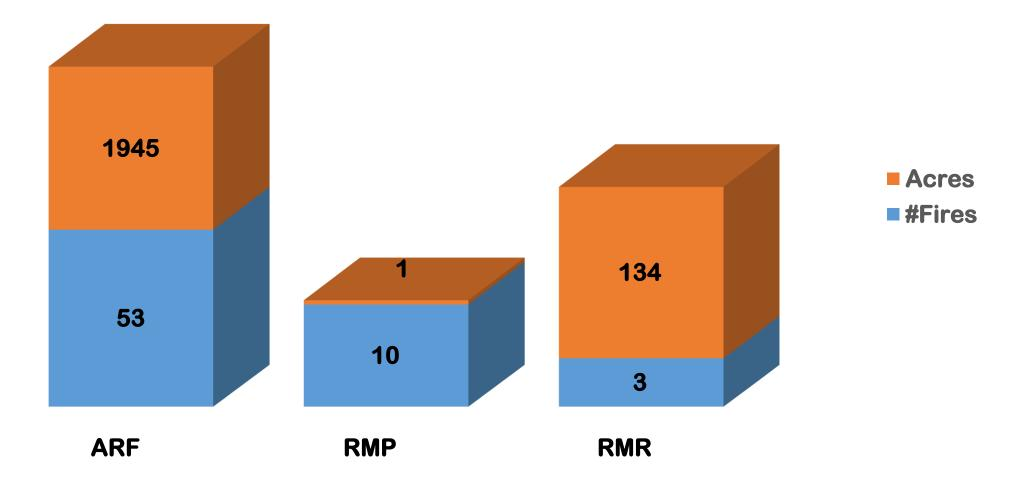
130 Fires 11,013 Acres

UNIT	AGENCY /STATE	HUMAN		LIGHTNING		TOTAL		
UNIT	(REGION)	FIRES	ACRES	FIRES	ACRES	FIRES	ACRES	
ARF	F5 (R2)	42	1,328	11	618	53	1,945	
RMP	NPS (IMR)	7	.7	2	.2	9	.9	
RMR	FWS (R6)	2	134	1	.1	3	134	
ADX	COUNTY/CO	3	1,005	0	0	3	1,005	
BLX	COUNTY/CO	6	634	4	.4	10	565	
ССХ	COUNTY/CO	9	1.92	1	2	10	3.92	
GLX	COUNTY/CO	2	.8	2	.3	4	1.1	
GRX*	COUNTY/CO	1	.1	2	.2	3	0.3	
LRX	COUNTY/CO	14	454	8	308	22	762	
MGX**	COUNTY/CO	1	100*	0	0	1	100	
SGX	COUNTY/CO	1	980	0	0	1	980	
WAX	COUNTY/CO	1	200	0	0	1	200	
WEX	COUNTY/CO	9	4,947	0	0	9	4,947	
УМХ	COUNTY/CO	1	300	0	0	1	300	
	TOTAL	99	10,085	31	929	130	11,013	

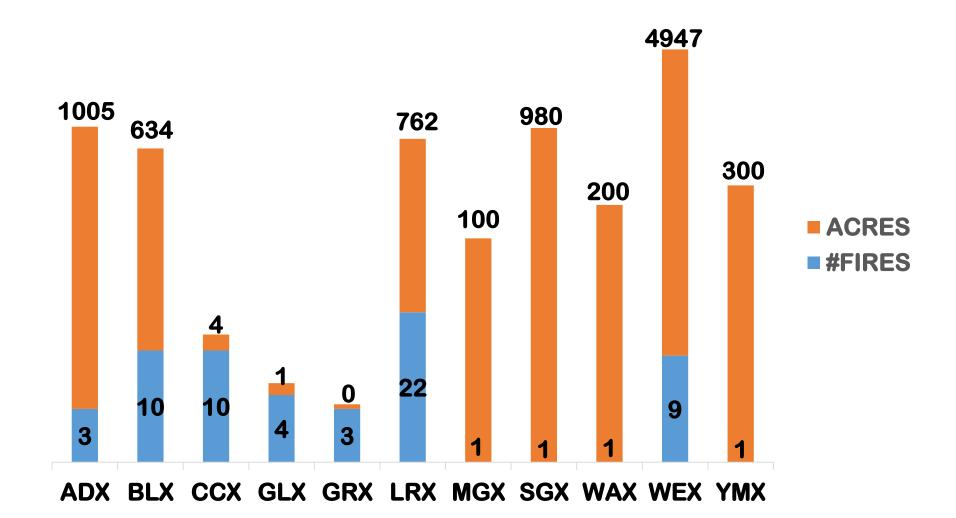
Previous 5								
years activity	Fires	Acres						
2015	110	13,866						
2014	81	2,257						
2013	84	2,520						
2012	128	160,767						
2011	122	4,799						
5 yr Avg	105	36,842						

GRX* Reports to another interagency center, so this is not their complete fire totals, simply FTC resources assisting local IA *MGX* Acreage is an estimate


of Fires / Acres by Federal Agency



of Fires / Acres by County

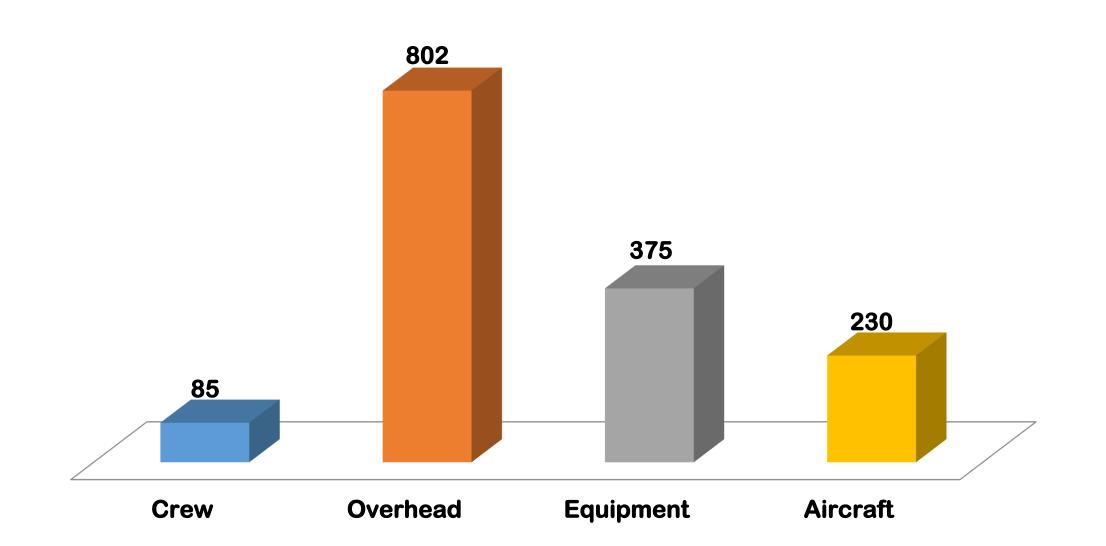


ARF Fires / Acres by Cause



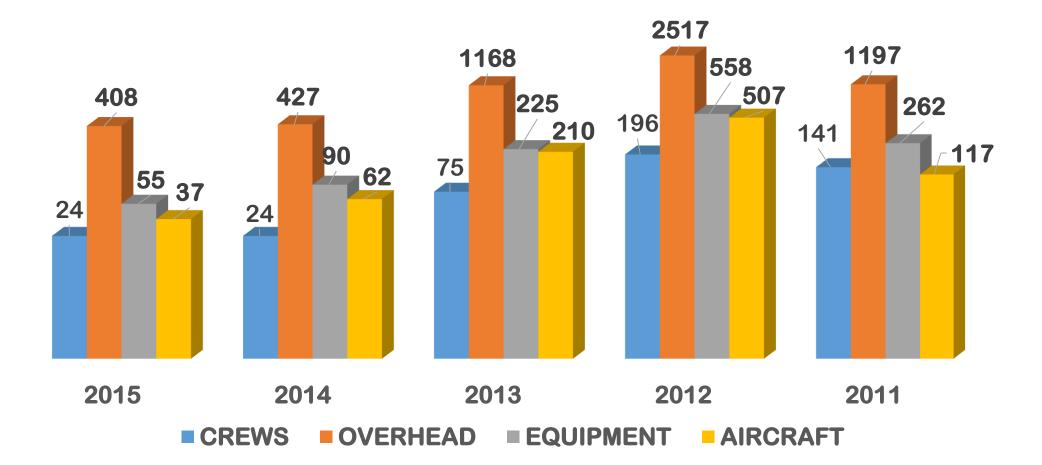
RESOURCE ORDERS 2016

Total # of Requests by Catalog

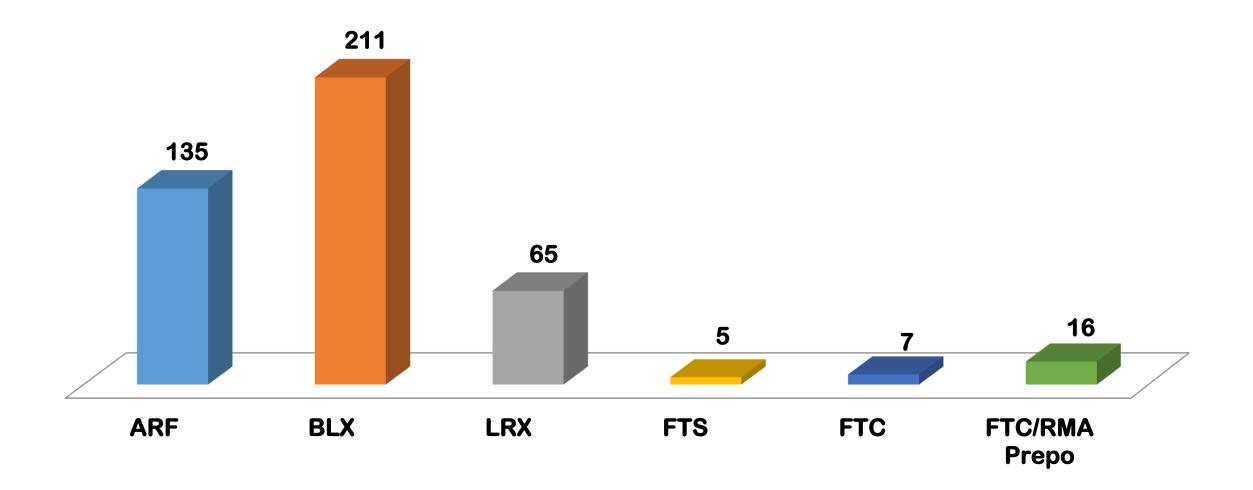


5 Year Request Average

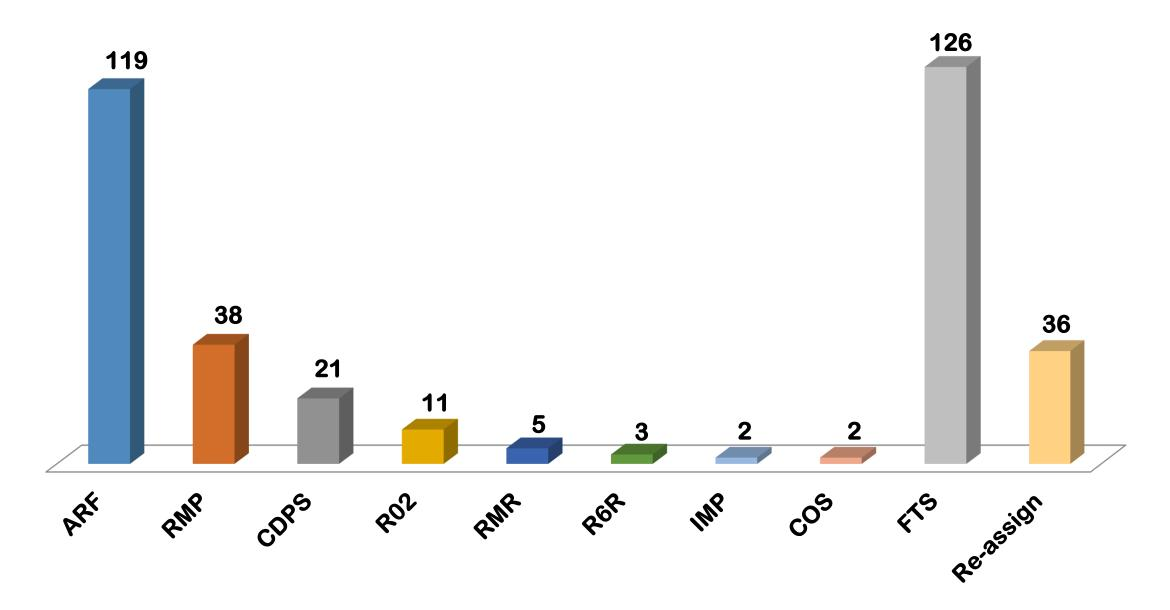
CREWS-92 OVERHEAD-1,143 EQUIPMENT-238 AIRCRAFT-186



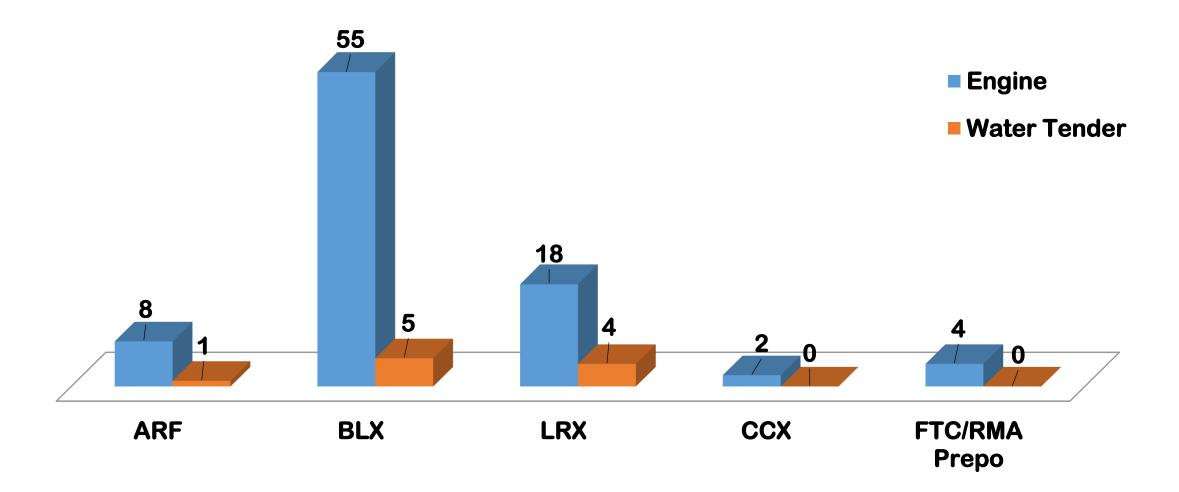
Overhead Requests in Zone by Agency



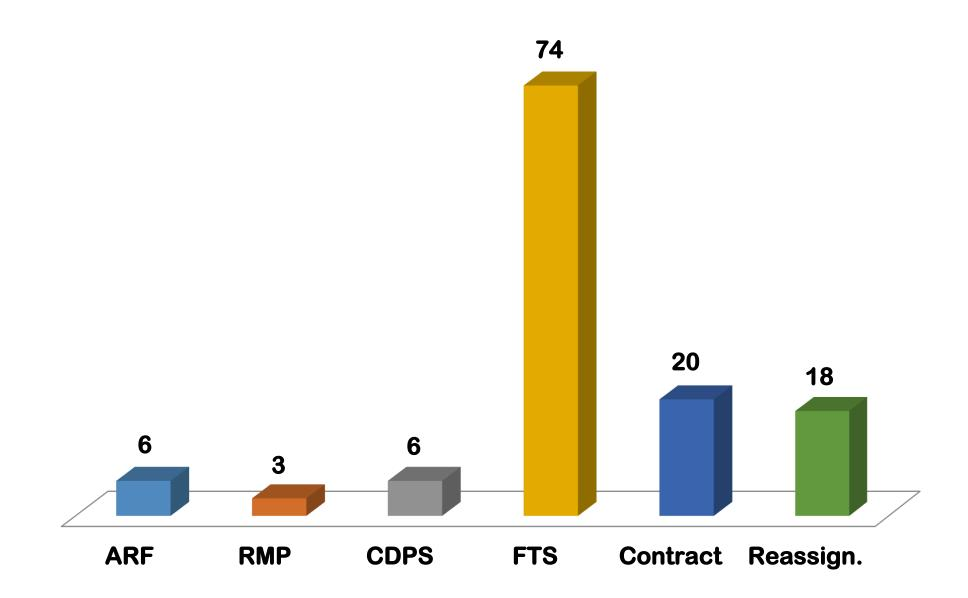
Overhead Requests Out of Zone by Agency



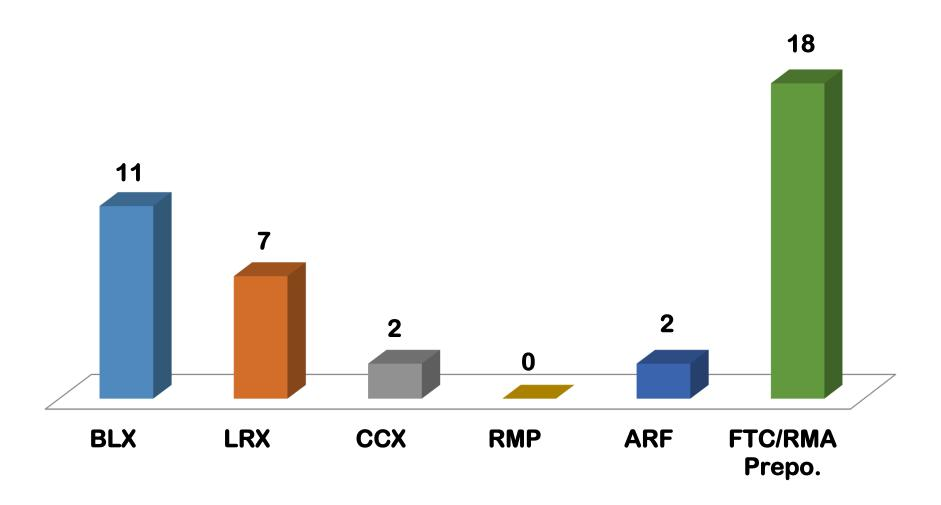
Engine / WT Requests in Zone by Agency



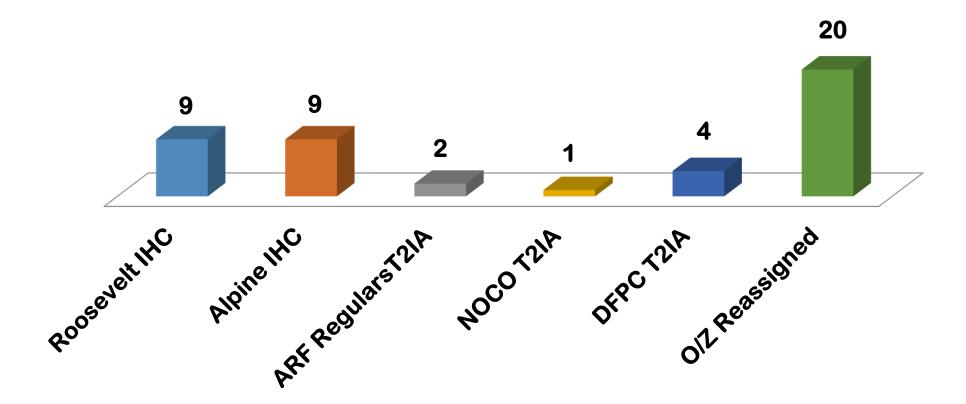
Engine / WT Requests Out of Zone by Agency



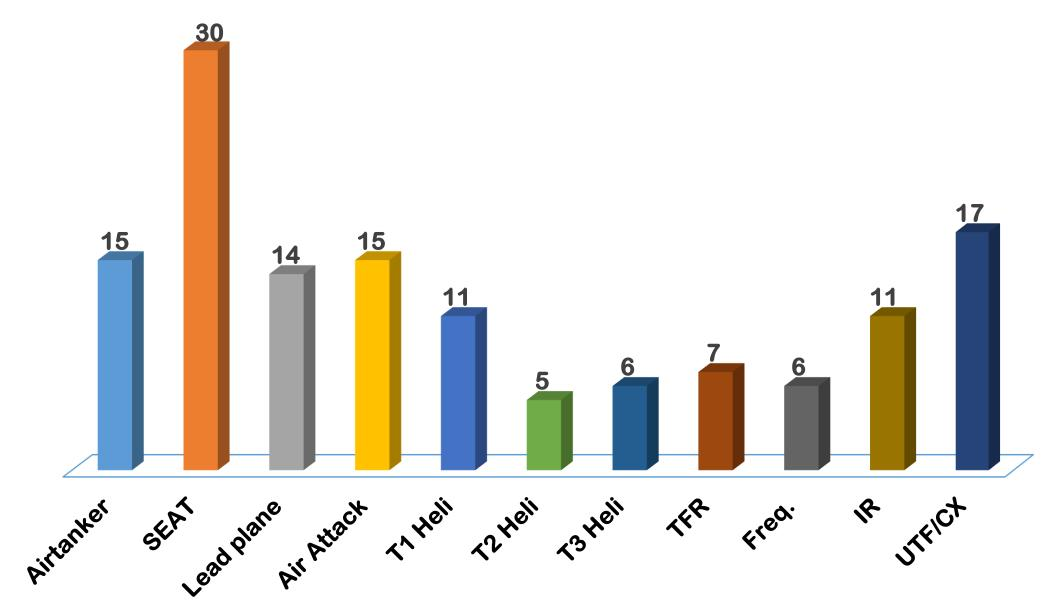
Crew Requests in Zone by Agency



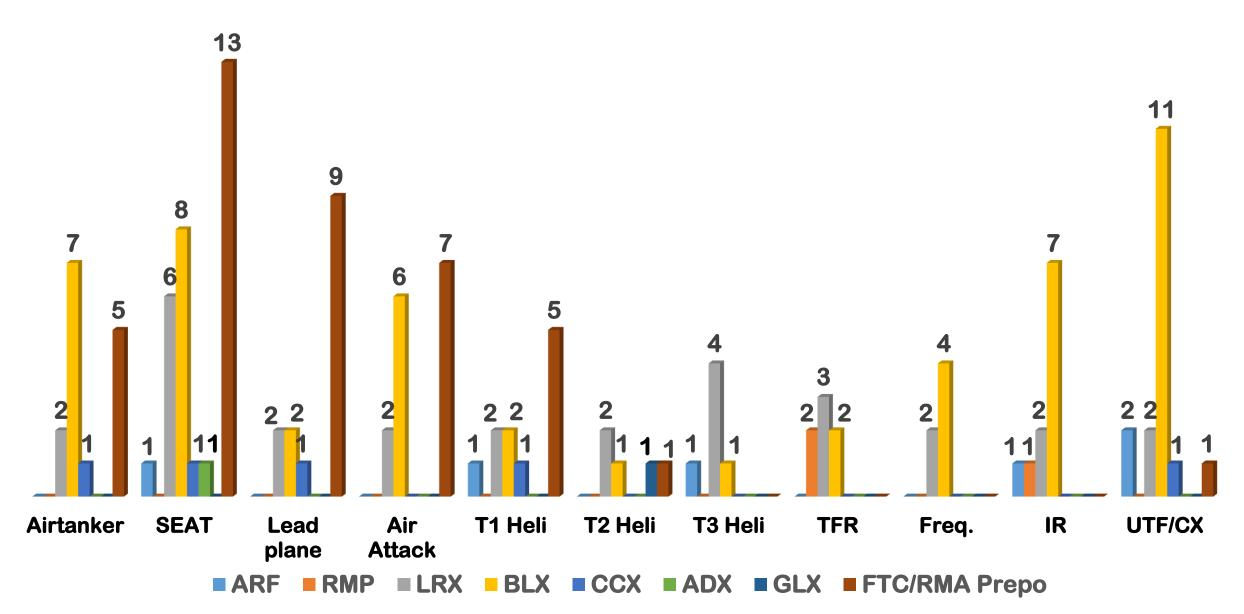
Crew Requests Out of Zone by Agency



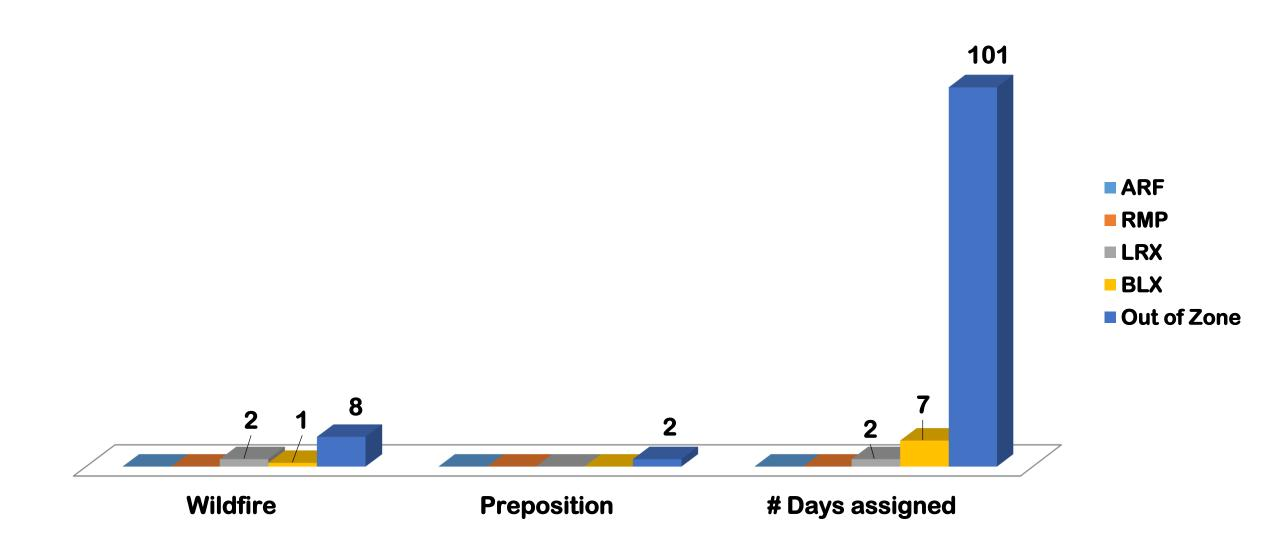
Aircraft Requests in Zone 2016 by Type

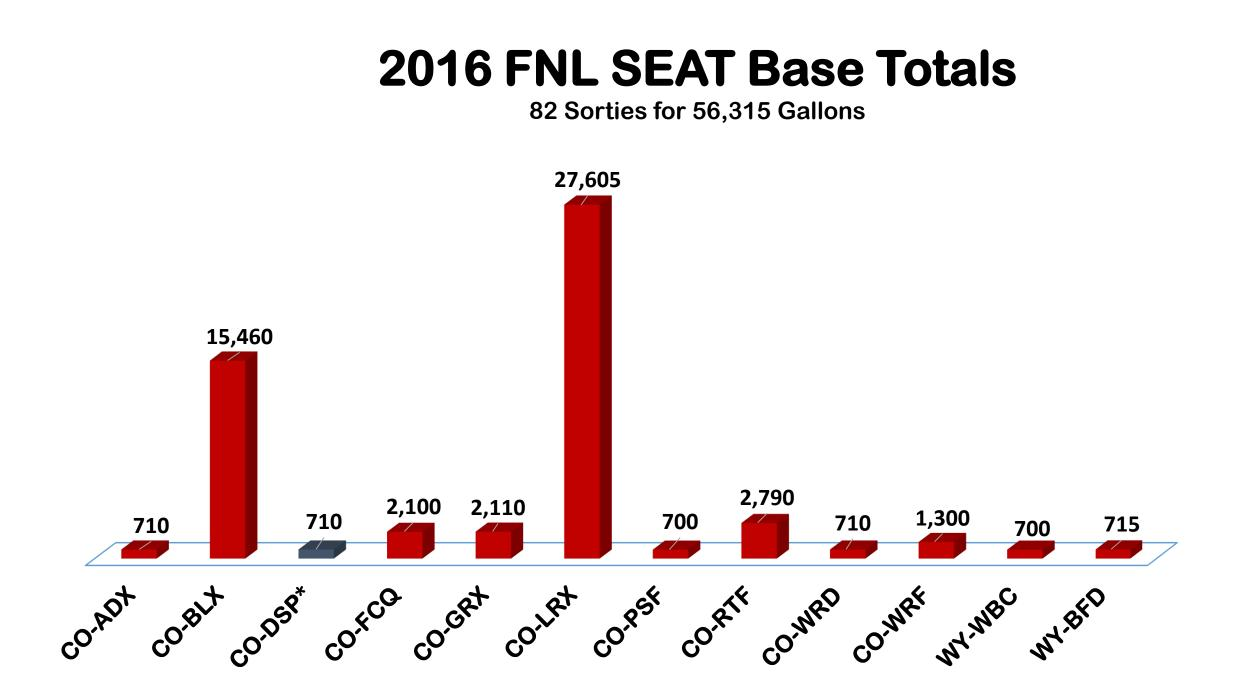


Aircraft Requests in Zone 2016 by Agency



Helicopter 9AC Use





2016 Jeffco Airtanker Base Totals

150 sorties for 324,267 gallons of retardant

